

Island hopping! Ios-Sikinos-Folegandros!

Plan Dates 2015-07-15

Island hopping in the Cyclades islands! A strong dose of the Aegean Sea!

By: Christina Koraki

PLAN SUMMARY



Day 1

1. Limani (port)

About region/Main cities & villages

2. Chora

About region/Main cities & villages

3. Panagia Gremniotissa

Culture/Churches & Monasteries

4. Archeological Museum of los Culture/Museums

5. Windmills

Culture/Monuments & sights

6. Mylopotas

About region/Main cities & villages

7. Mylopotas

Nature/Beaches

8. Magganari

About region/Main cities & villages

9. Local Products

Local Products & Gastronomy/Local products

Day 2

1. Alopronia

About region/Main cities & villages

2. Agios Georgios

Nature/Beaches

3. Kastro (Castle) & Chorio

About region/Main cities & villages

4. Sikinos Byzantine Museum

Culture/Museums

5. Windmills

Culture/Monuments & sights

6. The Monastery of Zoodohou Pigis (Chrysopigi)

Culture/Churches & Monasteries

7. The church of Episkopi (Diocese) Culture/Churches & Monasteries

8. Alopronia

About region/Main cities & villages

Day 3

1. Karavostasis

About region/Main cities & villages

2. Katergo

Nature/Beaches

3. Chora - Kastro

About region/Main cities & villages

4. Panagia

Culture/Churches & Monasteries



×

×

- 5. Chrysospilia
 Nature/Caves6. Ancient Temple of Apollo
 Culture/Archaelogical sites





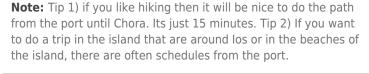
1. Limani (port)
About region / Main cities & villages



Απόσταση: Start - **Χρόνος:**

_ -

GPS: N36.72522906630194, W25.27386679252936





2. Chora
About region / Main cities & villages



Απόσταση: on foot 1.5km **Χρόνος:**

GPS: N36.723646779668755, W25.282793184130924

Note: TIP 1) During summer period in Chora, get ready for a lot of dance. Tip 2) In the afternoon return to Chora and through the alleys climb up to the top of the hill. There you will see a landscape in combination with the sunset will charm you.



3. Panagia Gremniotissa Culture / Churches & Monasteries



Chora Location:

Απόσταση: on foot 0.3km **Χρόνος:** 03′

GPS: N36.72365537914075, W25.281473537295597



4. Archeological Museum of Ios Culture / Museums



Location: Chora

Contact: T: (+30) 22860 91246

Απόσταση: on foot 0.2km **Χρόνος:** 02′

GPS: N36.7233028, W25.282278200000064



5. Windmills Culture / Monuments & sights



Απόσταση: on foot 0.4km **Χρόνος:** 05′

GPS: N36.723268401948374, W25.284965773432987

Note: Κυκλάδες χωρίς ανεμόμυλους δεν γίνονται!



6. MylopotasAbout region / Main cities & villages

Note: TIP: If you like camping, do not think twice Mylopotas is



Απόσταση:by car 1.5km **Χρόνος:**25΄

GPS: N36.716113272357795, W25.292577882617252



the area for you.

7. Mylopotas
Nature / Beaches



Απόσταση: on foot 0.3km **Χρόνος:** 04′

GPS: N36.71387715767899, W25.294466157763736



are right next!!

8. Magganari About region / Main cities & villages

Note: TIP: 1) If you like the sea then get ready for windsurfing and diving. TIP: 2) If you like dancing and shots the beach bars



Απόσταση:by car 15.2km **Χρόνος:**25'

.

GPS: N36.65977204403633, W25.372254770361337

Note: TIP: 1) The smell coming from the fish restaurants invites you to enjoy the traditional flavors. TIP: 2) Do not forget to visit Agios loannis.

9. Local Products

Local Products & Gastronomy / Local products

Note: You should definitely try the dairy products of the island!

Απόσταση: not available -

Χρόνος:





coffee under the shade of trees!

1. Alopronia About region / Main cities & villages



Απόσταση:

Start -

Χρόνος:

GPS: N36.67679326958122, W25.144355307592832



2. Agios Georgios Nature / Beaches

Note: Welcome to the picturesque port of Sikinos! Morning



Απόσταση:

by car 8.7km

Χρόνος:

14'

GPS: N36.693553429715315, W25.166231404318296



Note: Swimming time! TIP: 1) It is accessible either by car or by boat starting from the Alopronia. TIP: 2) You will find the beach a tavern where you can eat the delicacies of the island.



3. Kastro (Castle) & Chorio About region / Main cities & villages



Απόσταση:

by car 5.9km Χρόνος:

GPS: N36.696822439723576, W25.119636069311582





P Location: Kastro

Απόσταση:

by car 6.5km

Χρόνος:

GPS: N36.69599659768569, W25.118520270361387



5. Windmills Culture / Monuments & sights



Απόσταση:

on foot 0.3km

Χρόνος:

GPS: N36.69745471903761, W25.120633851065122



6. The Monastery of Zoodohou Pigis (Chrysopigi) Culture / Churches & Monasteries



Απόσταση: on foot 0.3km **Χρόνος:** 03′

GPS: N36.698663347336584, W25.123841773046934



7. The church of Episkopi (Diocese)
Culture / Churches & Monasteries



Απόσταση:by car 5.0km **Χρόνος:**20'

GPS: N36.66711235536695, W25.094047795309507



enjoy the sunset!

8. Alopronia
About region / Main cities & villages

Note: A short hiking trail among thyme takes you to the the Church of Episkopi! Definitely worth a visit! From there you can



Απόσταση:by car 8.2km **Χρόνος:**23′

GPS: N36.67679326958122, W25.144355307592832

Note: TIP: You can reacj Alopronia on foot by walking the path that starts from Chorio, leading to Pyrgari and reaches Alopronia.





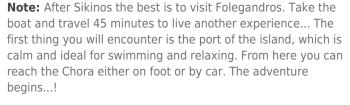
1. Karavostasis About region / Main cities & villages



Απόσταση: Start - **Χρόνος:**

. •

GPS: N36.61647666017394, W24.948474243066357





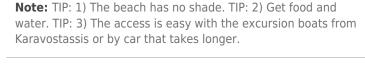
2. Katergo
Nature / Beaches



Απόσταση: by car 2.6km **Χρόνος:**

05′

GPS: N36.59635767216294, W24.9508775023437



Note: So picturesque and beautiful! TIP: 1) The church of Pantanassa has spectacular views of the island and the sea.



3. Chora - Kastro About region / Main cities & villages



Απόσταση: by car 5.5km **Χρόνος:**

08′

GPS: N36.62877284034228, W24.922381713769482



4. PanagiaCulture / Churches & Monasteries



Cocation:

Απόσταση:

on foot 0.4km

Χρόνος:

07′

GPS: N36.6303140299035, W24.925600364587353



5. Chrysospilia Nature / Caves



Απόσταση:by car 0.0km **Χρόνος:**

00′

GPS: N36.63314663871124, W24.928733184716748

6. Ancient Temple of Apollo Culture / Archaelogical sites



Aπόσταση: by car 0.0km Χρόνος:

00′

GPS: N36.63135582214774, W24.927789047143506

Πρόσβαση και Χρήσιμες πληροφορίες



los

Access

By boat: los has a frequent ferry link with the harbor of Piraeus and also with other islands of the Cyclades. Most conventional ferries approach the port after 7 hours of trip from Piraeus while the high-speed ferries only after 3,5 hours. The frequency of the itineraries varies depending on the season.

By plane: los does not have an airport and the closest is that of Santorini. However, it has a modern and fully-equipped heliport.

Domestic transportation

There is an interurban bus (KTEL) that accommodates most areas of the island as well as taxi.

Marinas: Those who visit los by their own boat, they can berth it at the marina of the port where they can replenish it with fuel, water, food as well as electricity.

Useful telephone numbers

Health services

Health Center: (+30) 22860 91227 Pharmacy: (+30) 22860 91562

Municipality

Municipality of los: (+30) 22863 60400

Police Authorities

Police: (+30) 22860 91222, 92222

Port Authorities

Port Authorities: (+30) 22860 91264

Other

Gas Station: (+30) 22860 92122, 91959

Useful information

In the summer, there are excursion boats that sail to Magganari and other small beaches that can be accessed only by boat.

Πρόσβαση και Χρήσιμες πληροφορίες



Sikinos

Access

Sikinos is linked by ferry with Piraeus either by speed boat (3.5 hours) or conventional (7.5 hours). The nearest airport is that of Santorini and from there depending on the ship you are in Sikinos within 1 to 2,5 hours. The island has a ferry link with other Cycladic islands such as los, Folegandros, Paros, Milos, Santorini etc. The frequency of service varies depending on the season. On the island there is a heliport.

For your transportation on the island you may use the local bus.

Useful telephone numbers

Health Services

Multi-clinic dentist: (+30) 22860 51211

Municipality

Municipality of Sikinos: (+30) 22860 51238

Police

Police: (+30) 22860 51222

Other

Petrol Station: (+30) 22860 51205, (+30) 6972320737 Boat to the beaches: Mr. Dimitris (+30) 6937261800

Useful information

- 1. There is wireless internet throughout the island.
- 2. There are no taxis at Sikino.
- 3. There are no banks on the island. You can use the National Bank ATM in Chorio.
- 4. There is no organized marina but you can anchor in the harbor of Alopronia and the municipality can bring you water (tel. (+30) 22860 51238) and the petrol station, fuel.

Πρόσβαση και Χρήσιμες πληροφορίες



Folegandros

Access

From Piraeus with high speed and conventional ferries (3.5-4 hours with speedboats 11 hours with conventional ships). Their frequency varies depending on the season. The island also has connections with other Cycladic islands (Milos, Santorini, Anafi, Sikinos, Syros, Paros, Naxos), Dodecanese islands and Crete with routes varying according to the season. The nearest airport is that of Santorini.

Useful telephone numbers

Health Services

Community Center: (+30) 22860 41222

Pharmacy: (+30) 22860 41540

Municipality

Community of Folegandros: (+30) 22860 41285

Police

Police Station: (+30) 22860 41249

Port Authority

Port Authority: (+30) 22860 41530

Other

Fuel supply port: (+30) 22860 41475, 41432

Lorry supplying water to the port: (+30) 22860 41051

Useful information

- 1. There are local buses which connect the port of Karavostasi with Hora and Ano Meria. There are always buses waiting when the boats arrive. In the island you will also find taxis.
- 2. There is an ATM machine under the Community Office
- 3. Boats connecting to the southern beaches leave from Karavostassis and Agali. There are also boat tours around the island.
- 4. There are no organized marinas, boats moor in the harbor, Karavostassis (maximum depth of 8m.) and the Bay of Agali called Vathi(maximum depth 29m.).
- 5. The island has a helipad